


Lake County Forestry & Fuels Update

Andy Lerch Feb 2024




#### **Context on Lake County**

- Population: 7,436
- Avg. Elevation 10,790
- Area: 384 mi<sup>2</sup>
- Water: 7 mi<sup>2</sup>
- Extensive Mining History
- 74% Federal Land



## **Lodgepole Pine Ecology**

- ~ 25% lodgepole pine cover
- Quick to establish
- Grows extremely dense
- Fire return interval 100-300+ years
- Low freq, high severity fire
- Forest Health




#### **Management Options**

Thinning

Patch Cuts or Clearcuts

Shaded Fuel Breaks


Defensible Space



## ARWC Work Prior to CWPP Update

- **2018 FRWRM** 
  - 54.5 acres treated

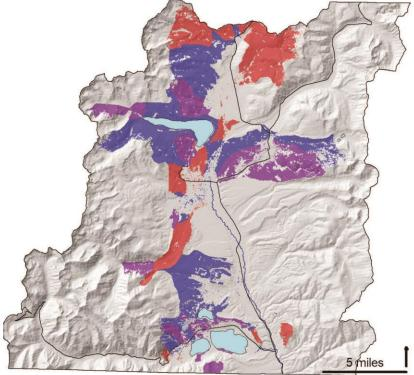
- Grand West Estates
  - 96.5 acres completed




# **Composite Conditional Net Value Change** cNVC Negative Neutral Positive

#### **Fuel Treatment Priorities**

■ Tier 1 (\$10M)
■ Tier 2 (\$20M)
■ Tier 3 (\$40M)



#### Current Projects: Lake County Community Chipping Program

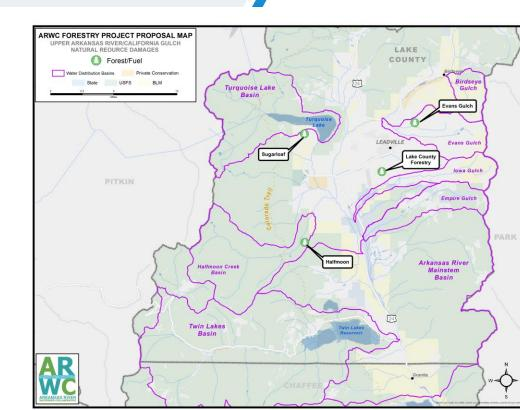


Colorado Mountain College Treatment Area Lake County Community WUI Project (Phase II) Colorado Strategic Wildfire Action Program – Workforce Development Grant

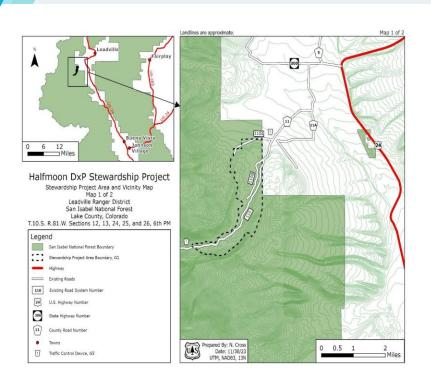


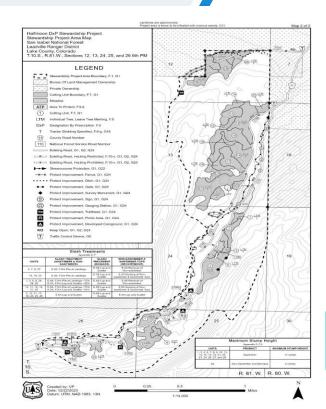
#### Current Projects: Natural Resources Damages California Gulch Grant <u>Upper Arkansas Comprehensive Watershed Restoration Project</u>

- Uplands Watershed Protection
  - 500 acres of treatments
    - USFS Halfmoon
    - Sugarloaf
    - Lake County BOCC
    - Evans Gulch



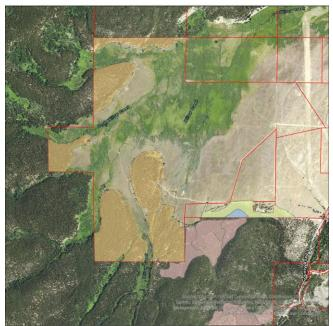
#### NRD: Halfmoon DxP Stewardship Project





#### **Halfmoon Cross-Boundary**

Natural Resources Damages: Uplands Watershed Protection Halfmoon Cross-Boundary Treatments











### NRD Sugarloaf



#### **Next Steps**

- Wildfire Ready Watersheds Twin Lakes
  - USFS Twin Lakes Project for potential stewardship
- BLM Preparing additional NEPA in Iowa Gulch
- Continue COSWAP
- Partnership with Lake Forest Health Council

